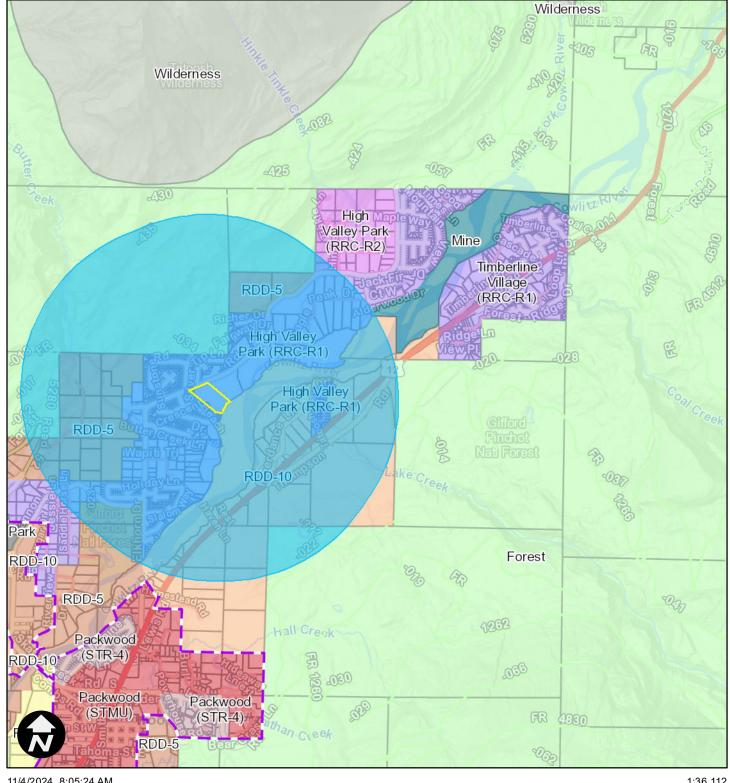
Lewis County - GIS Zoning within one mile radius



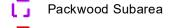
11/4/2024, 8:05:24 AM

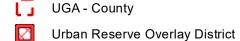
Parcels

0 1,600 3,200 6,400 ft

Buffer

NAD 1983 StatePlane Washington South FIPS 4602 Feet









Lewis County does not guarantee the accuracy of the information shown on this map and is not responsible for any use or misuse by others regarding this material. It is provided for general informational purposes only. This map does not meet legal, engineering, or survey standards. Please practice due diligence and consult with licensed experts before making decisions.